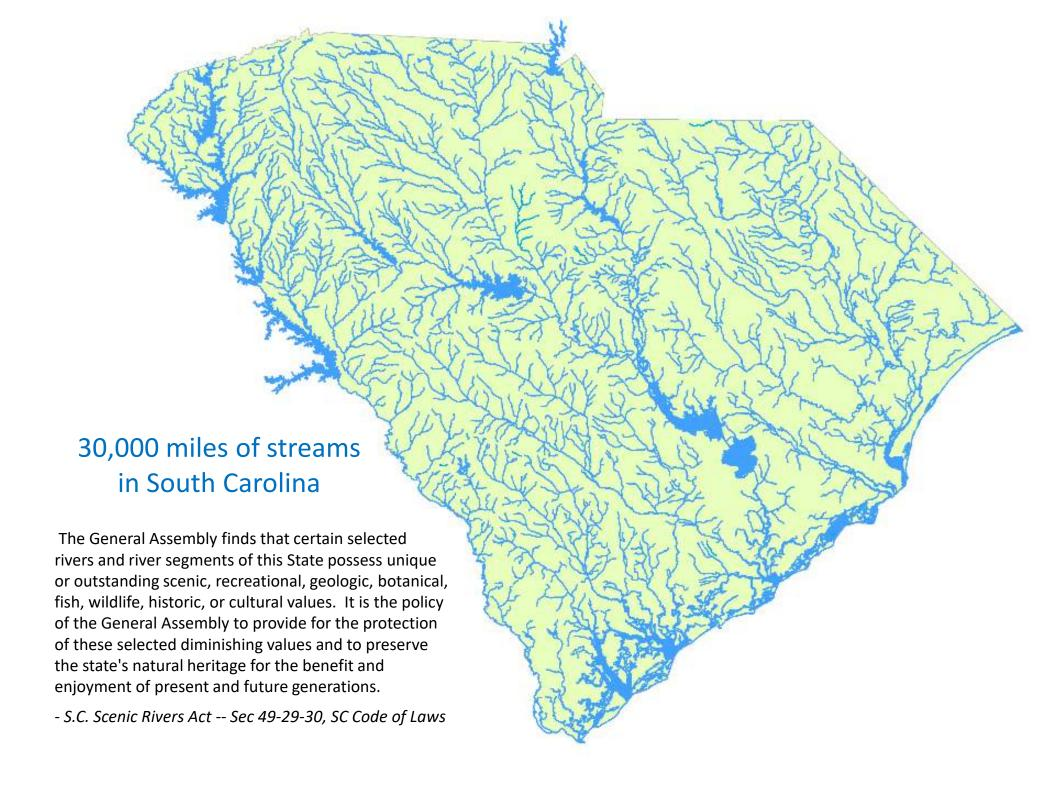


Middle & Lower Saluda S.C. Scenic Rivers

Bill Marshall S.C. Department of Natural Resources



S.C. Scenic Rivers Act

Provisions & Directives of the 1989 Act:

- State Scenic Rivers Program -- SCNDR as management agency
- Inventory and study of rivers -- identify rivers with unique or outstanding values
- Designation of scenic rivers eligibility study, public meetings, agency approvals, and legislation**
- Advisory councils assist and advise DNR on protection and management of designated scenic rivers
- River management plans
- Riparian land acquisition -- tax incentives for land donations
- The provisions "compliment and are part of the State Water Pan"
 - ** Under the 1974 Scenic Rivers Act, the Middle Saluda was designed by the SC Water Resources Commission and not by legislation

State Scenic Rivers Program

Purpose -- S.C. Scenic Rivers Act:

 Protect unique, outstanding resource values of S.C. rivers -- scenic, recreational, geologic, botanical, fish, wildlife, historic, and cultural

Approach:

- Non-regulatory. Community-based partnerships for river conservation & stewardship
- Advisory councils & management plans
- Tax incentives for land donations (fee simple or easements)

Project areas:


- Designated State Scenic Rivers
- River Corridor & Watershed Planning areas

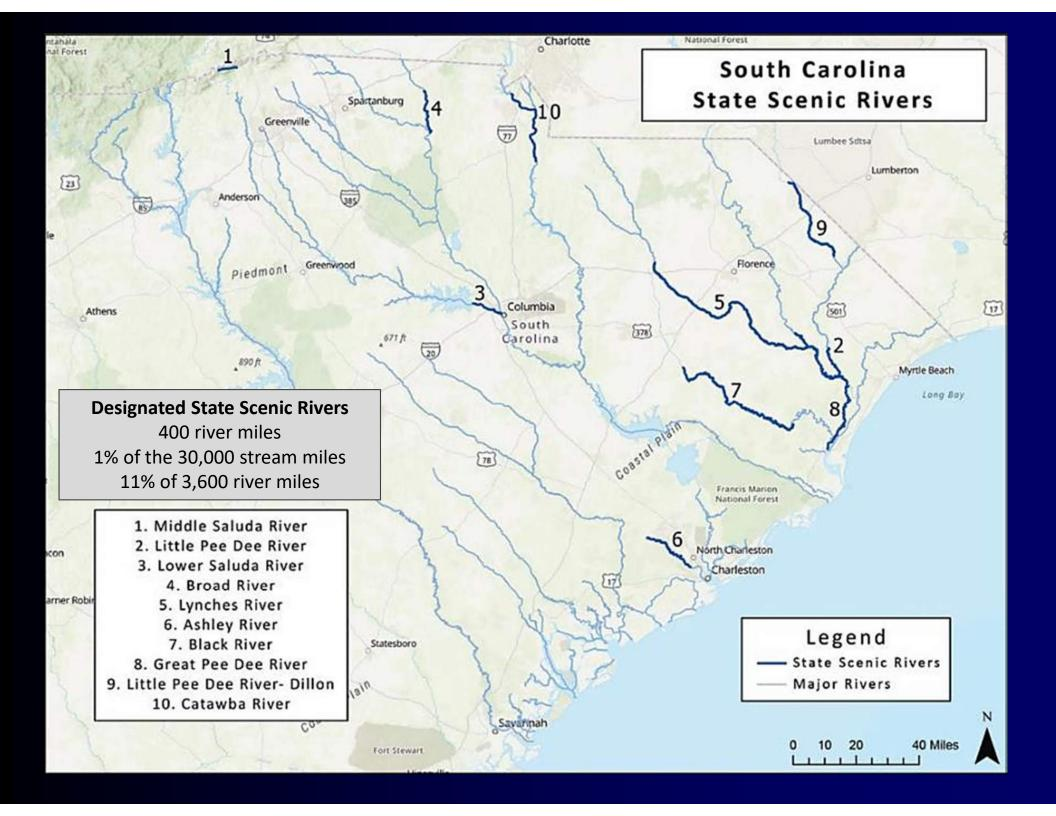



State Scenic Rivers Program

Program Results:


- Inventory & study S.C. Rivers Assessment
- Designations 10 State Scenic Rivers
 - Eligible but not designated Congaree, Little Pee Dee,
 Edisto, Whitewater and Thompson
 - Unfulfilled Scenic River Requests at least 5 rivers
- River corridor & watershed plans
 - Lower Saluda, Catawba, Edisto, and Reedy
- Project-level actions and outcomes by DNR & partners











River management plans

















Middle Saluda Scenic River

Outstanding river values:


- Inland fisheries
- Wildlife Habitat
- Recreational fishing
- Natural Features
- Water Quality



Lower Saluda Scenic River

Outstanding river values:


- Inland fisheries
- Recreational fishing
- Whitewater boating



Lower Saluda River Corridor Plan & Corridor Plan Update

River Interests/Issues, Goals, Recommendations


- Resource protection
 - Protection of riparian lands, habitat
 - Protect, enhance recreational fishery
 - Enhance instream flows
 - Reduce, eliminate pollution sources
- Public access & facilities
 - Saluda River Greenway Trails
- River-user safety info/alert system
- Law enforcement litter, trespass, etc.
- Saluda Hydro FERC licensing




State Scenic River Projects

Project-level actions & outcomes:

- Engage with public permitting and local planning
- Corridor plans to enhance public recreational access
- Landowner outreach, promote conservation practices
- River festivals, public outreach & education
- River safety awareness and law enforcement
- Water trails & trail guides
- Land protection
- Volunteer monitoring of water quality
- Trash cleanups



South Carolina Rivers -Treasures from mountains to sea



End